



The Highest Sand Dunes in Ireland. Five Fingers Strand, Lagg, Malin, Inishowen.

Photo by John & Sophie McLaughlin



# THE **RED** DOOR COUNTRY HOUSE



#### Restaurant, Bar and Exquisite Wedding Venue



### Serving Bar Food, Afternoon Tea, A la Carte & Sunday Lunch

Nestled among mature trees and landscaped gardens, The Red Door Country House stands proudly on the banks of Lough Swilly in the historic village of Fahan, just a few miles south of Buncrana in Co. Donegal.

Offering a modern Irish dining experience and stylish accommodation, a visit to the North West stretch of the Wild Atlantic Way isn't complete without experiencing The Red Door at the gateway to the Inishowen peninsula.

Fahan, Inishowen, Co. Donegal T: (00353) 7493 60289



www.thereddoor.ie

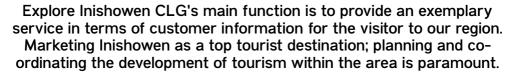
CONTENTS

About Us	pg 4
Visitor Map	pg 5
What's On	pg 6
The Inishowen 100	pg 8 - 14
Must See's	pg 15 - 20
Accommodation	pg 21 - 33
Food & Drink	pg 34 - 42
Leisure Activities & Attractions	pg 43 - 50
Golf	pg 51
Arts & Crafts	pg 52 - 56
Retail	pg 57 - 62
Travel	pg 63 - 65
Tour Guides	pg 66

Buncrana, Inishowen, Co Donegal under the Northern Lights: Adam Porter Photography



# **ABOUT US**



# **MEET THE TEAM**



John Kelly Programme Manager



Lisa Mc Laughlin Trade Liaison & Events Producer



Monica Roddy Visitor Experience Assistant



Ruth Mc Callog Marketing & & Digital Officer

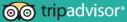
Inishowen Tourist Office, Go Visit Inishowen, Railway Road, Buncrana, Co. Donegal, Ireland

F93 VOAC, GPS: 55.129213, -7.457807

Telephone: +353 (0)74 936 3451 Email: info@govisitinishowen.com

www.govisitinishowen.com 🚯 🈏 🧿

Review us on TripAdvisor



# **Visitor Map**





# WHAT'S ON



Inishowen is home to wonderful events all through the year! We have the Buncrana Music Festival, world famous Clonmany Country Music Festival, Carndonagh 'Live in the Marquee', Earagail Arts Festival (Inishowen), Halloween Festival in partnership with our neighbours in Derry, the Greencastle Reggatta, Movile Festival and Inishowen Pride to name just a few!





HEALTH & WELLBEING





MUSIC EVENTS

#### CULTURAL/COMMUNITY & FAMILY FUN EVENTS



Keep an eye on www.govisitinishowen.com/directories/whats-on/ if you are planning to visit. Events in Inishowen are always enjoyed by locals & tourists alike



# **THE INISHOWEN 100** Coastal Scenic Route

The Inishowen 100 was named by the Irish Independent as one of the top ten scenic routes in the country. Officially starting in Newtowncunningham it hugs the coastline for one hundred miles finishing in Muff at the other end or entrance to the route whichever direction you travel it. For the most part this route aligns with The Wild Atlantic Way; the world's longest coastal touring route covering an astonishing 2,500km.

#### NEWTOWNCUNNINGHAM

Primarily an agricultural area, Newtowncunningham is surrounded by a rich and fertile landscape. Key sights include Blanket Nook and the Roman Catholic Church of All Saints, uniquely designed in the shape of a boat (representing St Peter's Barque). It is well worth a visit to view the varied artwork including a large oil painting by Thomas Ryan commemorating how the land for the first church here was granted by local landlord; Mr William Forward.

### BURT

This townland is steeped in history and boasts one of Inishowen's most iconic sites, An Grianan of Aileach. The ringfort stands on a summit 800ft above sea level and Grianan Hill has been the sentinel of Inishowen for over 3000 years. Grianan of Aileach also inspired the architectural 'masterpiece' of St Aengus' Catholic Church, which was designed in 1967 by Liam McCormack.

### BURNFOOT

Following the road from Burt to the village of Burnfoot, you will travel along an area which is known locally as the "Slablands". The unusually flat land here is noteworthy as it was reclaimed from Lough Swilly at the end of the 19th Century; it remains one of the largest organic farms in Ireland today. Burnfoot - is the anglicised version of the name "Bun Na hAbhann" or "Foot of the River" and shows the Scottish influence locally, as "Burn", a Scottish term for a small stream or rivulet. This is an excellent location to visit nearby Inch Wildfowl Reserve.

#### INCH

Situated on the South West corner of Inishowen is Inch Island, attached to the mainland by a wide causeway. Between Inch Island and the mainland lies a region of drained polder land, which has an area of 1,200 hectares. Here Whooper Swans are of international importance with on average 6,000 birds overwintering. During the 15th century, Sir Cahir O'Doherty built a castle near the southern end of the island, parts of which are still visible today. There is also a fully functioning pier on the northern side of the island with easy access to Lough Swilly.

#### FAHAN

This is the site of the ancient 7th Century Abbey of St. Mura. The cross of St. Mura marks his grave 654A.D. Other artefacts found here are the Wishing Stone and Greek Cross, both of which are set in the outer wall surrounding the site. Legible marked graves date from 1652 and include the names of the early plantation settlers of the area. Another grave worthy of note is that of Agnes Jones a nursing colleague of Florence Nightingale, who died in 1868. Across the road in the grounds of the Protestant Church is the mass grave of 68 victims of H.M.S Laurentic which was lost on January 26th, 1917 at the mouth of Lough Swilly following an attack by a German U-Boat. A major claim to fame for this village is that Cecil Frances Alexander, wife of the then Anglican Bishop of Derry, wrote "There is a Green Hill Far Away", "All Things Bright and Beautiful" and "Once in David's Royal City", while living in the local rectory. The focal point of Fahan is the Lough Swilly Marina, which provides a sheltered anchorage for 400 boats and yachts.



#### BUNCRANA

The principal and largest town in the peninsula, Buncrana sits prominently on the shore of Lough Swilly, which translates, from Gaelic into the very appropriate "Lake of Shadows". The importance of Lough Swilly to Buncrana during WWI became evident when Admiral Jellicoe moved his grand fleet from Scapa Flow to Lough Swilly. The Clan O'Dochartaigh has had a long affiliation with this town. The historic O'Dochartaigh's Keep at the entrance to Swan Park sits beside Buncrana Castle, which is accessible via the Crana Bridge. This is also the starting point of the costal walk to Fr Hegarty's Rock.Nearby is the location where the famous Irish revolutionary, Theobald Wolfe Tone, was captured on board a French warship during the 1798 rebellion. The town today has an abundance of bars and restaurants, nearby beaches and a children's play area.



#### **DUNREE & DESERTEGNEY**

Fort Dunree, perched majestically on a rocky outcrop overlooking Lough Swilly, demonstrates its vital role in coastal defence and neutrality protection with a complete expose of coastal artillery. The military museum has an array of artefacts, while the local cafe boasts to be 'The most scenic coffee shop in Ireland.' Newly developed hillside walks enable visitors to get breathtaking views of the Atlantic and Fanad Head. The monastic site of Desertegney is dedicated to St. Columba and the area is one of spectacular scenery overlooking Lough Swilly. In the distance lie the Urris Mountains; the famous Gap of Mamore.



#### MAMORE GAP

This has to be one of the most breathtaking locations in Donegal. Located five miles North of Buncrana, Mamore Gap passes between Mamore Hill and Urris at 800ft above sea level. This is a favourite spot for tourists and locals alike with its spectacular views of the Inishowen Peninsula and beyond to the broad sweep of the Atlantic Ocean. For the energetic it's the starting point of the Urris Lakes Loop and Butlers Glen Loop Walking Trails.



# URRIS

The trip down from the Urris Mountains, through the Gap of Mamore, towards Urris takes you on the steep winding road which is one of the most breathtaking in the country. The magnificent vista before you and below you stretches all the way to Dunaff Head. On a clear day you can see Tory Island. At the base of the mountain lie five beautiful Irish cottages, painstakingly restored to their original condition.



#### CLONMANY

Clonmany is located next to a river and overlooked by four imposing and awe-inspiring mountains; Bulbin is 1,500ft (457.1m), Raghtin More is 1,656ft (504.7m), Binion is 830ft (252.9m) but towering over them all is Inishowen's tallest, Sliabh Sneacht which is a mighty 2,019ft (615.3m). Just south of the village, is a short, but exceptionally rewarding walk through a wooded stream valley. It follows a very gradual incline over gravel paths coming to an end at an impressive waterfall; Glenevin Waterfall. There are picnic areas along the route to stop and enjoy the area. This traditional Irish village is home to the famous Clonmany Festival, Ireland's longest running and best known family festival.

#### BALLYLIFFIN

One of the highlights of this delightful little seaside resort is its magnificent stretch of golden sands, over 2 miles in length, known as Pollan Bay Beach which is superb for surfing. There is also a children's playground at the beach. Carrickabraghy Castle, built around '1500 AD' was a stronghold of the Clan O'Dochartaigh, one of its original occupiers being Phelemy Brasleigh O'Dochartaigh. It is accessible by walking along the beach. Ballyliffin is also home to one of Ireland's finest golf clubs with two outstanding, but contrasting links courses.

# $\bigcirc$

## ISLE OF DOAGH 🗧

Doagh Island is situated on the route from Ballyliffin to Carndonagh. This was an island until after the Ice Age, when melting ice left the sea at more than 50 meters below the present level. 6,000 years ago it was again an island to the mainland and wave action pushed ashore sand which was blown into dunes. There are records showing the Isle of Doagh itself inhabited as far back as the early 9th Century. The Isle of Doagh (BarMouth or Lagg) is a wonderful location for sea trout fishing, spinning or free lining Sand Eel from both sides of the channel.

# CARNDONAGH

The chief glory of this market town is the famous St. Patrick's Cross, dating back to the 7th century. It is one of the very early Christian crosses outside mainland Europe. The cross is 11ft. 6 inches in height and is regarded as one of the finest examples in Ireland of low relief carving. Alongside the cross are two pillar stones each carved on all sides. The most impressive sight to greet the visitor en route into town is the magnificent granitebuilt Sacred Heart Church, which towers above the town centre where four roads from the main compass points meet. Every single stone for this magnificent building was hand-carved and laid by Master Stone Masons from all over Ireland.



An interesting and unspoilt 17th century plantation village picturesquely situated at the head of Trawbreaga Bay. A Key feature is the bridge crossing the Ballyboe River; its ten arches spanning the bay. It is the second largest stone bridge in Ireland. The original triangular village green is still intact, planted with limes, sycamore and cherries, and recently with oaks to commemorate the O'Dochartaigh Clan. The Church of Ireland parish church has a fine three state battlemented tower with square pinnacles. The Lagg Road to Malin Head takes the visitor along the shores of Trawbreaga Bay. The Bay is an area of regional ornithological importance and has been declared a wildlife sanctuary.



MALIN HEAD

Visitors should not miss Banba's Crown, Malin Head. It is not just Ireland's most northerly point, but an area of great scenic beauty and of historical, scientific and ecological importance. The circuit of the Head will take you past the Radio Station, built in 1910. Here a tall derelict building known locally as "The Tower" was built by British Admiralty in 1805 to defend against a possible French invasion during the Napoleonic wars. It was used later as a Lloyds Signal Station. During the Second World War, the small huts were built and used by our defence forces to keep a lookout and protect our neutrality. It is a perfect starting point for a ramble along the cliffs to Hell's Hole, a remarkable subterranean cavern 250 feet long and 8 feet wide. Nearby is a picturesque natural arch which is known as Devil's Bridge.

# GLENGAD

For generations Glengad has been a traditional fishing area, a practice still continued today. At Glengad, the visitor can take in views of Inishtrahull, Rathlin Island and further out to sea to the Western Isles of Scotland. Glengad offers a safe viewing point called Portaleen Viewing Point with vehicle parking, bi-lingual information/orientation panels, a newly constructed natural stone boundary wall, new enhanced fencing, landscaping, accessible picnic benches and seating. This type of infrastructure provides a setting for local people and visitors to appreciate the landscape and cultural links to the land and sea. The addition of bi-lingual information panels at the viewing point is the latest development of an ongoing project to enhance visitor experience on the coastal touring route of the Wild Atlantic Way. Portaleen Viewing Point is a place where the community and tourists can now come together with unobstructed views across the coastal landscape, working pier and the Atlantic Ocean.



# CULDAFF

This picturesque village has two fine stone bridges and a triangular green featuring a now disused pump house. In Culdaff River you can see St. Boden's 'Boat', a stone in which he is said to have crossed from Scotland. Only the sceptic will doubt the marks of his fingers! Situated on a pretty estuary, the sandy beach has attained Blue Flag status. Culdaff is a fine walking area with cliff scenery stretching North-West to Malin Head and Southwards to Inishowen Head. The famous Shakespearean actor, Charles Macklin, was born here.



# KINNAGOE BAY

The scenery as you approach this beautiful cove is breathtaking. When you descend to the beach you feel as if you are in another world, feeling totally cut off by the sea in front and the sheer cliffs to every side. Glenagivney, called the "Queen of the Inishowen Glens," runs inland from Kinnagoe Bay towards Lecamy. An example of an ancient sweat-house can be found in Lecamy. It is

believed that the almost enclosed chamber was heated like an oven and people crept in and then, having been sweated, rushed out to immerse themselves in cold water. Tradition has it that they were used as a cure for rheumatism. It was also just off Kinnagoe Bay in 1970/71 that divers found the Spanish Armed Transporter, La Trinidad Valencera. On September 14th 1588, this 1,100 ton wooden ship had limped into anchor offshore then sank two days later.



#### BOCAN, GLENEELY, CARROWMENAGH, REDFORD

Bocan, Gleneely, Carrowmenagh and Redford are areas that contain possibly the widest range and greatest number of historical sites and ancient monuments in Inishowen. Among the ancient sites to visit inthese areas are, Cloncha Church, Cross of St. Boden, Larrahirril Court Tomb, Bocan Stone Circle, Kindroyhead Standing Stone and Carrowmore High Cross. These areas have also been the birthplace of many well-known authors who have contributed greatly to our knowledge of our past and still continue to supply us with some wonderful reading material. Brian Bonner, Sean Beattie, John A. McLaughlin, Hazel Clarke/McIntyre, Evelyn Ruddy, Neil McGrory and Bridget O'Toole have written some superb works on various aspects of life in the area as well as local and general history. Nearby is Tremone Bay where in 1848 a Young Irelander, Thomas D'Arcy McGee escaped from his pursuers and eventually ended up in Canada where he became one of the founders of the Confederation of Canada and a Government Minister.



### GREENCASTLE

This is a popular resort with a fine beach. It is an important commercial fishing port. It was once a place of historical importance. Richard de Burgo (often latinised as Richard de Burgo), the Red Earl of Ulster, selected the place as a site for a castle to dominate the O'Donnells and the O'Dohertys of Inishowen. This village has been synonymous with the sea for centuries and many generations of its people have sailed the seven seas. It is therefore only fitting that there is a Maritime Museum and Planetarium that houses hundreds of relics of the sea. The Irish National Fisheries College is also located here preparing young men and women for a life at sea. During the summer months, the ferry crosses the Foyle to the Causeway Coast it links Greencastle with Magilligan Point; both popular seaside locations.



# STROOVE

A favourite walk in Stroove (known locally as Shroove) leads to Port-a-doris -Port of the Door. The "Door" to the lovely cave is a natural arch. Here is a wishing well, where those who drink the water are said to have their wishes granted. Near Stroove, there is an ancient cross-inscribed pillar stone and a small modern cross. A spring dedicated to St. Colmcille spouts near the stone. The saint is said to have stopped here for water on his way to lona. Located close to Inishowen Head, this area has many lovely small coves including a beautiful sandy beach known as "The Big White Bay" overlooked by Stroove Lighthouse. Stroove has a European Blue Flag Beach with the standards that apply to this type of accreditation, it ensures that this beach is also an excellent place for bathing.



This is a busy scenic market town, located along the banks of Lough Foyle. Moville also is the ancestral home of Field-Marshal Montgomery of North Africa and El Alamein fame; it is called New Park House. To further emphasise this link, overlooking the shorefront is a row of wonderful Victorian houses built in 1884 and named Montgomery Terrace. These houses have all been tastefully restored to their former glory. This location is also the starting point to the Moville-Greencastle coastal walk.



# REDCASTLE

Ancient maps show two prominent castles along the banks of Lough Foyle, one of Redcastle, which was then called Caire MacEwlyn, and the second at Whitecastle, once called Garnagall. Both castles belonged to the Clan Mc Laughlin. Sadly, nothing remains of these castles today.



### QUIGLEY'S POINT

The village of Quigley's Point is also known as 'Carrowkeel' Located on the eastern shore of the Inishowen peninsula, overlooking Lough Foyle. Quigley's Point lies on the main road between Derry City and Moville and is a key Junction for travellers heading for most areas of North Inishowen.





This small village on the border of Donegal and Derry has a Church of Ireland built by the Harts of Kilderry House which dates from 1737. The house itself, part Palladian in design, dates from the 18th century. Muff is in the parish of Iskaheen or in Gaelic, Uisce Chaoin, "pure waters" - because of a holy well near an ancient church. This parish has numerous famous historical connections. One is the ruin of an old church, which lies outside the village opposite the existing Catholic Church of St. Patrick. This old ruin with its graveyard is reputed to date from the 8th century. The second famous item in this parish is the plaque inserted in the wall of this same old church, which reads: "Eoghan, Prince of Inishowen, Son of Niall of the Nine Hostages, died 465 of grief for his brother Conall. Baptised by (Saint) Patrick and buried in Uisce Chaoin." The third is the "Giant Stone," locally known as the "Morton God Dolmen". It is a collapsed dolmen or an ancient burial place, thought to be the largest in Inishowen. Such monuments were used as graves for chieftains and also as "altars" for pagan worship.



## **MUST SEES**





#### **BURT CASTLE**

One of Donegal's best known castles due to its prominent location along the Derry-Letterkenny road, Burt castle was constructed during the reign of Henry VIII and an exciting discovery of coins from 1525 and 1547 was made close by. A castle of strategic importance to the O'Dochartaigh's, it eventually fell to English control in 1608 after Cahir O'Doherty's failed rebellion in which he sacked the English ruled Derry, Lifford & Strabane. Though noted to be in ruin by 1833, the castle remains an impressive historic sight and while situated on private ground, it can be viewed quite closely from the nearby road.



An Grianan of Aileach Stone Fortwas reconstructed in 1870 and built on the site of the original 1700BC ring fort located in Burt. High on a hilltop 800 feet above sea level, the ancient fort looks out over the beautiful waters of Lough Swilly and Lough Foyle, providing breathtaking views of lnch Island below, and an excellent panorama of Counties Donegal, Derry, Tyrone and Antrim.



#### INCH WILDFOWL RESERVE

As Ireland's premier wetland site, the Inch Wildfowl Reserve is a Special Protected Area under the EU Birds Directive. It is an internationally significant destination for thousands of migrating birds from three different continents; including geese, swans, ducks and other waders. The infrastructure at the reserve caters for outdoor recreational activity such as walking, running and cycling on a popular 8km looped path with seating, and viewpoints. There are also a number of bird hides which are open to the public. This scenic pathway follows around the lake edge and offers panoramic views of the surrounding agricultural landscape and wetlands.



#### ST MURA'S CROSS

The site of the ancient Abbey of St. Mura lies in Fahan Village. This monastery flourished during the seventh century. The most interesting object from this period is the cross of St. Mura, thought to mark his grave of 654A.D.The stone slab bears an interlaced cross on each face, and on one side there are two figures flanking the foot of the cross and bearing an undecipherable inscription on their garments.



#### AMAZING GRACE COUNTRY

Ireland's beautiful Lough Swilly was the setting for a dramatic story which changed the life of a foul mouthed slave trader; John Newton In 1748, Newton, then a slave trader, was sailing to England when his ship was caught in a violent storm. When all hope was lost, he found refuge on the shores of Lough Swilly. Believing God had saved him he changed his ways and went on to pen one of the most famous and well-loved songs of all time – "Amazing Grace". The Amazing Grace Park is located beside the tourist office and a short walk along the shore takes you to The Amazing Grace Viewing Point.



#### O'DOHERTY'S KEEP

Located beside Crana Bridge, The Keep was originally constructed between 1410-30 as a two storey building with a third storey added in 1602 for Sir Cahir Rua O'Doherty, the last Lord of Inishowen. After O'Dohertys failed rebellion and subsequent death in 1608, the English Crown's Lord Deputy Arthur Chichester claimed it. In 1610, during the Plantation of Ulster, he in turn leased the 'Keep' to Captain Henry Vaughan whose grandson Colonel George Vaughan built Buncrana Castle between 1716-18.



#### **CRANA BRIDGE**

The omnipresent symbol of Buncrana, Crana Bridge is a six arched stone bridge leading to Buncrana Castle, built by George Vaughan in 1718; now a private dwelling. The original town of Buncrana was citied by the castle but was subsequently moved by Vaughan to the present day main street. The bridge is located at the entrance to Swan Park which is a much loved amenity, ideal for leisurely river walks.



#### FORT DUNREE

In the Irish language Dunree translates as Dun Fhraoigh, meaning, "Fort of the Heather," indicating that is was an important defensive location throughout history. Today however, its stunning natural beauty, abundant wildlife, military museum, coastal artillery display and "The most scenic coffee shop in Ireland" are drawing increasing numbers of visitors to one of Inishowen's most beautiful locations.



#### **GLENEVIN WATERFALL**

This stunning waterfall is located on the outskirts of the village of Clonmany. Its wedge shape cascades fresh mountain water descending over black rock from an astounding height of 30 feet. A designated car park, walkway and picnic areas are provided. The entrance to the waterfall car park can be found beside The Glen House B&B.



#### **CARRICKABRAGHY CASTLE**

On the Isle of Doagh near Ballyliffin are the ruins of what was once an impressive 16<sup>th</sup> century structure, Carrickabraghy Castle. It is situated on an imposing rock formation at the edge of the Atlantic Ocean with wonderful views. The castle has undergone significant conservation work making it an excellent site to visit for anyone with an interest in Irish history or the O'Dochartaigh Clan Castles.



#### ST PATRICK'S CROSS

St. Patrick's Cross is situated in Carndonagh and dates back to around the 7th century, making it one of the very early Christian crosses outside mainland Europe. The cross is beautifully decorated with carvings which reflect both the Christian traditions with biblical reference and also the older Celtic art of interlacing patterns. This suggests the success achieved in converting the lrish from a Druid based religion to Christianity.



#### **KNOCKAMANY BENS**

The Lagg road to Malin Head takes the visitor along the shores of Trawbreaga Bay. The Bay is an area of regional ornithological importance and has been declared a wildlife sanctuary. The road rises sharply following the coastline around the Knockamany Bens with magnificent views of Trawbreaga Bay from the car park. On a clear day Tory Island can be seen to the west. One of Donegal's most beautiful beaches is at Lagg, known as the "Five Fingers Strand". It has some of Europe's Largest Sand Dunes which began to form in their present position about 5000 years ago. The tough marram grass grows best when sand is blown on top of it and here great sand hills up to 30 metres high have been built up by the action of wind blowing sand from the beach.



#### **NORTHERN LIGHTS**

As the most northerly point in Ireland, Inishowen is undoubtedly the best place on the island in which to witness the astronomical phenomenon of aurora borealis. Due to the low light pollution, Malin Head, Dunree, Mamore Gap and Dunaff are prime locations in which to get the perfect photograph, while softservenews.com provide real time maps and updates on the likelihood of the northern lights being visible.



#### **MALIN HEAD**

Malin Head is the location of Ireland's most Northerly Point. It is a signature point for anyone doing a tour of the Wild Atlantic Way. The tip. Banba's Crown is named after Banba, a goddess of the Tuatha De Danann, the mythological tribe said to have lived in Ireland in ancient times. Banba and her sisters Eriu and Fodla became the patron goddesses representing the sovereignty and the spirit of Ireland. Standing high at Banba's Crown is a grey derelict building locally known as 'The Tower' Initially constructed by the British Admiralty in 1805 as a Napoleonic lookout tower to help defend against a possible French invasion. It was later taken over by Marconi as an important signal station for news between America and Europe though modern technology has since made it redundant. In 1870 the first weather reports were recorded, and in 1902 the first wireless message was sent from Malin Head to the ship S.S. Lake Ontario Natural attractions along the cliff edge include a spectacular subterranean cavern known as "Hell's Hole" and a natural arch called "Devil's Bridge". On a good day the Scottish Islands. Tory Island and nearby Inishtrahull Island are visible, the cliff edge include a

Inishtrahull Island are visible the cliff edge include a spectacular subterranean cavern known as "Hell's Hole" and a natural arch called "Devil's Bridge". On a good day the Scottish Islands, Tory Island and nearby Inishtrahull Island are visible.



#### **BOCAN STONE CIRCLE**

This impressive monument is situated near the village of Culdaff located on pasture land near St. Mary's Church Bocan just outside the village of Culdaff. With a diameter of 65-75 feet, originally consisting of 30 standing stones (of which 12 remain upright) Bocan Stone Circle's impressive six feet high orthostats evoke images of life in Inishowen five millennia ago.



#### THE TEMPLE OF DEEN

The well preserved remains of a megalithic tomb dating from 1500BC-2000BC, the Temple of Deen (sometimes referred to as Laraghill Cairn) is situated on the opposite side of the road from the Bocan Stone Circle.



#### LA TRINIDAD VALENCERA

It was just off Kinnego Bay in 1970/71 that divers found the Spanish Armada Transporter, La Trinidad Valencera, a 1,100 ton wooden ship. It was badly damaged in a storm and had limped into anchor offshore on September 14th 1588 but sank two days later. Many artifacts have been recovered from this vessel and can be seen in the Tower Museum in Derry.

#### CNOC AN UININN, GLENEELY - SPITFIRE MEMORIAL AND VIEWING POINT

On November  $30_{th}$  1941, a RAF Spitfire was just 3 minutes flying time away from his base at Eglinton Airport when 23 year old Roland 'Bud' Wolfe (he was from a unit made of completely American personnel) had to bail out of his aircraft before it crashed into the bog half a mile away. Seventy years later that Spitfire was located by a team led by avation historian, Jonny McNamee. Marking the location today is a memorial plaque with a panoramic view.



#### NORTHBURGH CASTLE

In the village of Greencastle, is the much ruined but still impressive structure "Northburgh Castle". It was built by Richard de Burgh (De Burgo), The Red Earl of Ulster, in 1305. On a prominent rock, close to the shore it was strategically important to protect Gaelic Ulster from invasion. This awesome building utilised the advanced construction techniques of the Normans and the remarkable use of the natural rock to build a fortress intended to prevent attacks from Scotland and to act as a staging post for the final assault on the heartlands of Gaelic Ulster.

F

Whether it's a romantic weekend or a singles break, a family gathering or a group of friends 'away for the craic', Inishowen has accommodation to suit every occasion.

There's a bed to meet every budget; ranging from Spa hotels to Hostels, Guesthouses, B&Bs, self catering and- camping.

The Irish are renowned for their hospitality and in Inishowen you'll find a warm welcome, a home from home – perhaps you'll never want to leave!

Find your perfect place to stay on our website and then book direct to get the best rates



Find your place to stay in Inishowen on our website www.govisitinishowen.com/directories/stay/



BALLYLIFFIN LODGE \* \* \* \* Co.Donegal Weddings Leisure & Spa Local Produce Cuisine Quality Accommodation

00 353 74 93 78200 www.ballyliffinlodge.com







Certificate of Excellence Winners 2011 to present



WILD ATLANTIC WAY





### Best 4 Star Hotel & Golf Resort, Co. Donegal 2023

Our superb 4 star hotel resort is nestled on the shores of Lough Foyle in Inishowen. With our 94 newly refurbished rooms, unrivalled location, views and award winning dining, we are the perfect base to explore the Wild Atlantic Way. We are also located 20 minutes from Derry. Our on site facilities including leisure, spa and golf makes the Redcastle Hotel & Spa the perfect destination for a getaway all year round.



W: www.redcastlehotel.com E: info@redcastlehotel.com T: +353 74 93 85555



# www.caravanandcampingireland.ie

# WE WELCOME MOTORHOMES, TOURING CARAVANS AND TENTS. GLAMPING YURTS AVAILABLE ONSITE.





# Jonny O's Aul House

Newly renovated luxury cottage, situated near Stragill Beach. This cottage has luxury outdoor facilities which has stunning views overlooking Lough Swilly.

The cottage can accommodate and welcomes both small and large bookings. It has 5 large bedrooms, all rooms are finished to the highest standard, king sized beds, with en suites, wall mounted smart tvs, free high speed WiFi and a number of sofa beds throughout the property.

Jonny O's is located near beautiful beaches, peaceful walks with majestic scenery, numerous golf courses and loads more great attractions in Inshowen, along the Wild Atlantic Way.



Jonny O's Aul House, Stragill, Buncrana, Co. Donegal, F93 R29F Phone: 074 93 15421 Email: jonnyosaulhouse@gmail.com

# EXPLORE DONEGAL WILD ATLANTIC WANDERER SELF CATERING HOLIDAY HOMES



Friends, Family, Romantic Getaways... We have self catering accommodation throughout Donegal to suit your needs!

### STAY WITH US...FEEL AT HOME WILDATLANTICWANDERER.COM

#### If you prefer hotter climes stay at CASA MICHAEL MARBELLA, SPAIN

T: +353 868599995 E: WILDATLANTICWANDERER@HOTMAIL.COM



f

• 8 BEDROOMS

• 350M2 PRIVATE VILLA + POOL • AIR CONDITIONING

FABULOUS SPACE TO SLEEP 18/20

@thewildatlanticwanderer

• WIFI

BARBEQUE

COVERED TERRACE

26



The Frontier Hotel is a family run traditional hotel. Renowned for our 3 star accommodation, fine dining and friendly staff. Situated in Bridgend, at the gate of the Inishowen peninsula and the Border of Derry, the Frontier Hotel is the perfect location for exploring Inishowen and beyond.

#### Bonemaine, Bridgend F93 XH29

🕲 +353 74 93 68667

🖂 thefrontierhotel@hotmail.com 🏻 🌐 frontierhotel.ie



@TheFrontierHotel frontierhotel.ie



FOR THE BEST ROOM RATES BOOK DIRECT SAVE 10% ON B&B RATES

BAR FOOD SERVED ALL DAY

# Explore the shore, only a 5 minute walk to the beach!



53 (74) 93 61005 | www.lakeofshadows.com | info@lakeofshadows. Grianan Park, Ardaravan, Buncrana, Co. Donegal, F93 VY36



+353 (74) 93 61144 | www.inishowengateway.com | info@inishowengateway.com Railway Road, Buncrana, Inishowen, Co.Donegal, F93 PPH9



ATGRIATIAT

ΟΤΈ

'Make it Special, Make it An Grianan'

+353 74 93 68900
Speenoge, Burt, Co. Donegal
info@angriananhotel.com - angriananhotel.com

# Sandrock Holiday Hostel

WILD ATLANTIC WAY

Ireland's most Northerly point, Mallin Head

Port Ronan Pier Malin Head, Inishowen Peninsula, Co. Donegal

### t: 086 3256323

Rest of world code: 00353 e: <u>sandrockhostel@gmail.com</u> www.sandrockhostel.com

# THE **HARBOUR** INN HOTEL



The Ideal Place to Stay when Touring the Inishowen Peninsula The Harbour Inn is a modern 30 bedroom, family run Inn beautifully located in Buncrana, Co. Donegal. Situated on the hillside overlooking the beautiful sandy beaches of Lough Swilly & the greens of The Northwest Golf Club. Truly an area of outstanding beauty with all the natural landscape and right on the shores of the Wild Atlantic Way coastal route. With outside room access and no corridors we offer a safe environment for our guests!

Ludden, Buncrana, Co. Donegal F93 V57X Tel: +353 (0)74 932 1810 Email: info@harbourinn.ie Www.harbourinn.ie



# **BAR & RESTAURANT**

### **OPEN 6 DAYS (CLOSED TUESDAYS)**

SERVING FROM 4PM EACH DAY & FROM 12.30PM ON SUNDAYS

# 353 (0)74 93 85455

info@theboathouseredcastle (f) theboathouseredcastle www.theboathouseredcastle.ie















# Barrons Café and Bed & Breakfast Fáilte Ireland Approved Bed & Breakfast Lower Main Street, Moville (Below A.I.B.)

We serve a wide selection of food comprising of light snacks and sandwiches to main meals of fish, chicken, burgers, steaks, gammon, mixed grill and salads all at a REASONABLE PRICE. We are famous for our ALL DAY BREAKFAST. Children's Menu Available.

Our accommodation is en-suite with tea/coffee, tv and radio. Open ALL YEAR from 9.30am daily

### Phone: 074 9382472

Barrons Cafe Check out Facebook for our LUNCHES & DAILY SPECIALS



#### Secluded Thatched Cottage, near Hill Walking & Beaches



Nestled for hundreds of years among the ash and sycamore trees at the foot of Coolcross Hill, Rashenny, this peaceful setting surrounds you with panoramic views of Trawbreaga Bay and the Atlantic Ocean. Yet its only minutes to the beaches and golfing.

This fully restored 3 bedroom, 2 bathroom cottage lets you live in an authentic Irish thatched Cottage, but with all the modern conveniences we are all used to. Including Electric car charging.

## www.irishthatchedcottage.com/



#### WESTBROOK HOUSE B&B



Westbrook House is surrounded by beautiful gardens and is situated on the banks of the river Crana. Five minute walk to the town center. This

old Georgian house is tastefully renovated & offers modern en-suite

accommodation combined with old style hospitality, comfort, character and charm. Select breakfast menu to choose from including gluten free options. Located on the Wild Atlantic Way & the "Inishowen 100". Free WiFi. Ample car parking available. Westbrook House has received numerous awards including Tidy Towns, Booking.com, Failte Ireland, Wild Atlantic Way and the Green Hospitality Certificate.

MARY MARGARET GRANT, WESTBROOK, BUNCRANA,INISHOWEN, CO. DONEGAL Tel: 074 9361067 / Mobile: 086 2104662 Email: mgwest@eircom.net Web: www.westbrookhouse.ie

#### WHITESTRAND - ECO FRIENDLY BED & BREAKFAST + SELF CATERING



Mary Houghton has been welcoming guests to Whitestrand Bed and Breakfast (B&B) and Self Catering at Malin Head, Inishowen since summer 2000.

Whitestrand B&B is situated near the most northerly point of Malin Head and offers modern comfortable bed and breakfast accommodation. We have 3 bedrooms, all of which have ensuite bathrooms, multichannel TV and free WIFI broadband and also a tea and coffee station.

Testimony to the popularity of this Inishowen B&B accommodation close to Ireland's most northerly point, is the increasing number of visitors returning to our accommodation year after year. Set in an area of outstanding natural beauty Whitestrand B&B and self catering rentals offers visitors the perfect holiday base.

#### Mob: 086 8229163

Email: whitestrandmh@gmail.com Web: www.whitestrand.net





McGrory's Hotel is a family owned hotel with a reputation for providing a unique experience through award winning food and drink, friendly service and a great night's sleep as well as traditional music. The hotel consists of 17 comfortably styled bedrooms, a restaurant, two relaxed authentically irish bars. It is the perfect location to explore the Wild Atlantic Way with nine discovery points only a scenic drive away. Located minutes from Culdaff beach with swimming, canoeing, surfing, sea and shore angling only a short drive away. It is the perfect to escape the pressures of the outside world and experience Donegal at it's best.

> Main Street, Culdaff, Inishowen Co Donegal Tel: 00353 (0) 749379104 • info@mcgrorys.ie • www.mcgrorys.ie

## **TULLYARVAN MILL HOSTEL**



A 19th century renovated corn mill situated on the 'Wild Atlantic Way' approx, 1.5km from the seaside town of Buncrana. The 51-bed hostel has 2 x 12 bed dorms, 4 Family Rooms & 1 Double/Twin. All equipped with en-suite shower & toilet facilities. Single Rooms on request. Rooms with disabled en-site facilities available. FREE WiFi & Free Car Parking.



Tullyanvan Mill

Community, Enterprise & Cultural Centre, Mill Lane, Buncrana, Inishowen, Co. Donegal. Tel:00353 (0) 74 9361613 • Email: info@tullyarvanmill.com Facebook: TullyarvanMill • Twitter: www.twitter.com/TullyarvanMill



# Lissadell house

**Self-Catering Apartment** 

2 ensuite bedrooms Living room & kitchen





Location: Railway Road, Buncrana, Ireland Email: lissadellbb@gmail.com Phone: 074 9362617





-

Inishowen is home to top-class culinary chefs serving an array of dishes and dining experiences to suit every budget, from bespoke cafes and award winning bistros, to high-end restaurants and tastes for the culturally curious.

The locally sourced sea food is of the highest quality. Unwind in one of our cosy pubs with an open fire as warm as the Inishowen welcome.



Inishowen Oysters Photo Crocknagee oysters



Find your place to eat and drink in Inishowen on our website



17'S ALL GOOD

f 0

# JOYCE'S BAR & LOUNGE Carndonagh

OYCES BAR & LOUINGE

INISHOWEN JOYCES

LODGI

# LIVE SPORT MUSIC & EVENTS ACCOMMODATION PARTIES COURTYARD - BEER GARDEN



Established in 1939, O'Flaherty's is one of the most popular pubs in the area. Now in its third generation, it is a friendly family-run bar with a great atmosphere and somewhere you'll always feel welcome whether you're a local or a visitor to the seaside town. The pub is also the home of traditional Irish music. You can hear some every Wednesday night and always draws a crowd. One of the most popular pubs in the town for locals and visitors alike and within walking distance to most restaurants in the town, it's an ideal place to spend your evening out.There are always lots of promotions in the bar, and the cocktails are definitely worth a try. The menu changes regularly so why not call in today and find out what's on offer!



The OTB is a popular Music Venue where some of Ireland's best talent perform. It can also be hired for private parties and it's a venue to celebrate your most important occasions.

The staff at O' Flaherty's Bar will ensure that you have an occasion for your family and friends to remember.

Contact 0860572608 for any private party bookings.

O'FLAHERTY'S BAR 41 MAIN STREET, BUNCRANA, CO. DONEGAL TEL: +353 7493 61305

## Market House Cafe



#### Clonmany Co. Donegal

T: (074) 937 6772



O markethousecafe



#### ubiquitous.

food & drinks main street, buncrana

about us





#### hours

open weekly | noon - 9pm closed tuesday

join us. (074) 932 2320 ubigrestaurant.com

## award-winning contemporary Irish

restaurant on the main street in buncrana. we serve lunch, dinner, beer & wine, cocktails, sunday roasts, tea & coffee, and early bird specials.



## Seaview Tavern

#### **IRELAND'S MOST NORTHERLY GUESTHOUSE**

The Seaview Tavern is located in Malin Head. At the start (or end) or the Wild Atlantic Way and it is well know for it's beautiful coastal scenery, unspoiled beauty and thriving birdlife.





Ballygorman, Malin Head, F93 ED30, Ireland E: seaview tavern@outlook.com T: 00353 74 937017 / 00353 86 8543181



## FIREBOX GRILL · STEAKHOUSE

— Fahan, Co. Donegal -

#### **OPEN 7 DAYS A WEEK**

Make your reservation via our website or call us or00353749360137

STEAKHOUSE OF THE YEAR yeschef awards 2023













Tul na Ri, is one of Inishowen's leading entertainment centres, not only in the summer but throughout the year. Disco every Saturday Night and Every Bank holiday Sunday! Everything in the one place for a fantastic night out! Join us on Facebook! SEE YOU THERE! Carndonagh, Co. Donegal

NIGHTCLUE

#### Tel: 074 93 74310 // tulnaree@hotmail.com



FISHERMAN'S WHARF COFFEE AND SANDWICH BAR IS AN IDEAL PLACE TO ENJOY FINE SPECIALITY COFFEE AND GREAT FOOD!

b - B.

Treat yourself to our freshly made sandwiches, paninis, wraps and scones, as well as delicious cakes and traybakes. Indoor and outdoor seating available. Open 7 days per week from 9am-5pm.

@Fisherman's Wharf+353 (0)74 9361510
@fishermanswharf\_buncrana

#### OSCAR'S CAFE BAR & RESTAURANT Main Street, Buncrana





#### Book @ www.primavera.ie or Call(074) 932 1931

#### Farren's Bar Malin Head



Farren's Bar is Ireland's most Northerly pub. The Bar has been in the Farren Family for six generations since 1825! It has a warm friendly local atmosphere which is the ideal place to sit and relax for a pint and a chat. Entertainment

most nights during the summer months, live music, quizzes, discos and traditional music. In winter, play pool, enjoy a real fire, chat and the craic. Delicious lunches served using fresh local produce till 4pm. Coffee and pizzas also available all day.

Malin Head, Inishowen, Co. Donegal Tel: 00353 74 9370128 Email: farrensbar@hotmail.com Facebook: Farren's Bar



#### Front Hill House



Front Hill House is an extra spacious holiday home with panoramic views over the North Inishowen landscape towards Lough Swilly and the Fanad peninsula.

This 6 bedroom home can accommodate up to 13 people comfortably and is equipped with free wifi and an integrated sound system. Surrounding the property there are mature gardens with a play area for kids (trampoline and swings). The patio area, on the southern side of Front Hill House, takes full advantage of the magnificent views - the sunsets are a sight to behold.

Gory Hill, Meenagory, Buncrana, Co.Donegal

fronthillhouse@outlook.com@fronthillhouse





#### LEISURE ACTIVITIES & ATTRACTIONS

There's a fantastic variety of exciting and interesting attractions and activities in Inishowen to suit just about everyone here.

It could be a gentle stroll along a sandy beach to scaling sea-stacks on the rugged coastline; angling on a local river or spotting basking sharks on the Atlantic Ocean. Take a bike or go horse riding, go karting, kayaking, surfing or diving; whatever your age, whatever your pace, there's something for you to enjoy in Inishowen.



Kayaking in the caves at Fort Dunree



Find your activities & attractions in Inishowen on our website

Maritime History

Inishowen

earn about the rich maritime history of the local area and Ireland. See how people made a living from fishing or boat building, how some went to a life at sea, as crew or passengers, and how lives were lost or saved.

I

Maritime Museum

& Planetarium

Planetarium

See how dinosaurs once lived millions of years ago or learn how our great and amazing universe was made. Our 30-seater planetarium has shows for kids as young as 4, right up to adults.

**P**VR Headsets

Come and try our new exciting VR headsets. Experience what it was like in a Kite Balloon protecting a convoy close to Lough Foyle during WW1. And see what it was like for two 16th century Spanish Armada ships, La Girona and La Trinidad Valencera when they got into difficulty off the Donegal coast.



Inishowen Maritime Museum & Planetarium Old Coastquard Station, Greencastle, Co. Donegal, F93 T028

TEL: 074 9381363 Email:greencastlemaritime@outlook.com Inishowenmaritime.com





#### Summer Camps throughout the summer months



#### Clonmany, Inishowen, County Donegal, F93 Xv88

Get in Touch Telephone: +353 (0)74 937 6772

General Enquiries: info@clonmanycommunitycentre.ie

Childcare: afterschool@clonmanycommunitycentre.ie

Clonmany Fabrics Shop: crafts@clonmanycommunitycentre.ie

#### www.clonmanycommunitycentre.ie





#### Tel: 00353 86 777 3272 www.halfwaykarting.com

F Halfway Karting @Halfwaykarting



WATER & LAND ACTIVITIES AWESOME INFLATABLE PARK! SEAFRONT LOCATION & CAFÉ MOVILLE, CO. DONEGAL





**BOOK NOW** 

#### www.inishadventures.com

Email: info@inishadventures.com



Call Us: 074 938 5903







BOOK IN TODAY

IRELAND'S ONLY HOVERCRAFTING CENTRE

WWW.LIMITLESSNI.COM INFO@LIMITLESSNI.COM 028 777 22235 Football Golf

Hovercrafting

<u>Laserclay-</u> <u>Pigeon</u> <u>Shooting</u>

Laser Tag

Powerturn Buggies

<u>Target Archery</u>

Team Games



#### Visit Muff Community Park!

#### Welcome Point on the Wild Atlantic Way (South) and North West Greenway, Muff to Derry Tourist Information Available



This Multi Use Community Venue boasts a Playground, Multi-Use Games Area, Open Parkland, Tourist Information Point, Outdoor Gym Equipment & 'The Cabin' Coffee Shop/Café

IDEAL FOR A FAMILY VISIT, COFFEE DATE OR CATCH ONE OF OUR PROGRAMMED EVENTS





Birthday Parties and other special events are now catered for at Muff Communnity Park, to book or for further information contact 074 93 84572

f 🙆 Muff Community Forum

AUTUMN/WINTER PROGRAMME Tractor Run Sunday 17th September Shop Sale in St Mary's Hall October Date TBC Halloween Disco in St Mary's Hall Friday 27th October Christmas Craft Fair Saturday and Sunday 25th & 26th November Santa's Grotto & Festive Evening Sunday 10th December Stay up to date with our social media for more details

**Crana Stables** 


## SUMMER PONY CAMPS

Starting July every Tuesday, Wednesday and Thursday INCLUDES ONE HOUR HORSE RIDING EACH DAY No experience needed / Booking Essential Limited Spaces each week

> Contact Aisling (086) 161-6351 Email: crana\_stables09@hotmail.com

Gift Vouchers Available

Cleenagh Ballymagan, Buncrana Donegal, Donegal, F93E2XY





#### Best 4 Star Hotel & Golf Resort, Co. Donegal 2023

#### Dubai Duty Free Official Supplier, Irish Open 2018

Our Inishowen location gives you easy access to world class championship courses such as Royal Portrush, Portstewart and Castlerock Golf Club in under 45 minutes by catching the Lough Foyle Car Ferry from nearby Greencastle to Magilligan in Co.Derry or just over an hour drive.

Our newly refurbished rooms, unrivalled views, 9 hole golf course, dining, and spa is perfect for golf breaks in the north west of Ireland.

> W: www.redcastlehotel.com E: info@redcastlehotel.com T: +353 74 93 85555



#### **North West Golf Club**

Lisfannon, Buncrana, Inishowen, Co Donegal Tel: 0749361027 (Office) 0749361715 (Shop) Email: secretary@northwestgolfdlub.com



Golf Club Facebook @northwestgolfclub Twitter: twitter.com/northwestgc Website: www.northwestgolfclub.com

Situated on the shore of the Swilly in County Donegal, on the Wild Atlantic way, The North West Golf Club has been described as the St Andrews of Ireland. Established as an 18 hole links course in 1891 it is one of the 9 founding members of the Golfing union of Ireland. The North West Golf is a challenging course that offers breathing taking views and fantastic hospitality. This hidden gem in the rugged North West of Ireland is surely not to be missed.



We run bespoke adventures, tailored for you, connecting with spectacular places in the North West of Ireland.

Our guides help you discover dynamic habitats and the vibrant, living heritage beneath the surface of these wonderful land and water-scapes.

Book Now for an adventure to cherish with friends or family.

T: +44 7775 911198 St Columbs Park House, 4 Limavady Rd, Derry E: hello@farandwild.co.uk



Monday -Saturday 10-6pm Sunday 12-6pm (winter Hours Vary)

instagram.com/wainsworldbuncrana f www.facebook.com/wainsplay

10 Milltown Business Park, Buncrana, Co. Donegal na F93 PH63 Gluten free options and daily food specials

Birthday Parties from €9.50 Loyalty Cards Available Summer Camps End of season tours

Play, parties, seasonal events -book via website, tel or email

Tel: 0749322450 Mobile: 0868551507 @www.wainsworldbuncrana.ie &wainsworldbuncrana@gmail.com Ballyliffin Golf Club +353 74 9376119 Links Golf Excellence



Buncrana Golf Club Tel: (074) 9362279 Email: buncranagc@eircom.net www.buncranagolfclub.com



## 9 HOLE LINKS COLF COURSE

51



Inspiring artists create wonderful pieces of fine art, traditional crafts, pottery, bogwood sculptures and photography reflecting beauteous surroundings.

Visit the artists, see their work, and perhaps take a little bit from Inishowen home with you.



Five Finger Strand - by Adam Porter

## **Photos From Ireland**

#### Northern Lights & Landscape Photography



## The Northern Light Gallery & Studio www.inishowenart.ie



## Gallery, Arts & Crafts, Photo Tours

Home to fine art landscape and astro photographer Adam Rory Porter and local artists in Buncrana. 14 Lower Main Street, F93 W90V. Tel: 086 3552500



## Hary Crowley

#### Mary Crowley's Artist Studio and Gallery

The Anchorage, Tiernasligo, Clonmany, Co Donegal, F93 H9C8, Ireland. Tel: (00353) (0)86-2664554



Mary Crowley finds inspiration for her original watercolours from the landscapes of Inishowen, with it's ever changing colours, rugged beauty and atmosphere.

Visitors are welcome at her Artist Studio where you will find her latest watercolours on her easel.

Tel. 353 862664554 marycrowleyart.com email: art.marycrowley@yahoo.ie

Tweedilydee

HANDMADE DONEGAL TWEED

Bows | Bow Ties | Shawls | Ribbons | Hair Bands | Scarfs



11 Castle Avenue, Buncrana, Inishowen, Donegal. +353 (0)86 270 7283 | www.tweedilydee.com



#### RETAIL

K -

Donegal is world-renowned for its traditional products and crafts, rich in history and offering fantastic quality.

Textures and vibrant colours of wool & tweeds that blend in naturally with Pottery, Crystal and Art.

In Inishowen you will find a multitude of retail outlets owned and operated by local people.

Support local during your stay if you can.





Find retail outlets in Inishowen on our website



#### Londis Mc Kennas Buncrana



ALL YOUR ESSENTIAL GROCERIES Deli corner Sit-in diner Laundry Motorhome Electricity Cards for your stay at the Aire site in Buncrana

Across from Go Visit Inishowen Tourist Office

Monday to Friday : 6:30 am - 10 pm Saturday: 7 am - 10 pm Sunday: 8am- 10pm Contact Information: Mobile: (074) 936 2299 Email: ciaranmck@live.ie

#### Carndonagh Nursery & Garden Centre



Come and visit Irelands most Northerly Nursery and Garden Centre located on the Wild Atlantic Way. We stock a large selection of plants, including Trees Shrubs Hedging unusual Perennials Seaside plants, bedding plants, Containers and Baskets indoor plants and garden sundries. Horticultural advice and garden design service available.

#### **OPEN ALL YEAR**

Mon - Sat 8.30am - 5.30pm Closed Sundays

Tel: 074 93 74540 Moss Road, Carndonagh, Inishowen, Co. Donegal F93 A897

## eilís galbraith

Lower Main Street, Mill Brae, Buncrana, County Donegal, Ireland Tel: +353 (0)86 396 4141 www.eilisgalbraith.ie













#### <u>CLONMANY</u> FABRICS & CRAFTS

Visit Us: Clonmany Community Centre, Clonmany, Inishowen County Donegal, F93 Xv88

#### Call 087 149 6630

Email crafts@clonmanycommunitycentre.ie



#### **ROCKWELL ORNAMENTS**

Specialists in moulded interior & exterior ornamental features. A wide selection of furniture, planters, water features & figurines are available in various finishes: Stonewash White, Gold, Antique Gold, Silver and Copper

#### For enquiries call +353868354262 or drop in to see the displays Drumfries, Inishowen. F93 R250

う)@rockwellornamentsltd









#### Best 4 Star Hotel & Golf Resort, Co. Donegal 2023

Cara Organic Spa is a truly relaxing and holistic experience. Let us pamper and relax you within the peace and tranquillity of the spa on the shores of Lough Foyle.

The visit to Cara Organic Spa is more than just about the treatment. It is about the welcome, the calming scents, the caring hands and the refreshing fruit and tea. The Leisure Club at the Redcastle Hotel & Spa comprises a fully equipped fitness suite, sauna, steam room and swimming pool designed with a variety of underwater massage jets, micro bubble seats and neck showers.

> W: www.redcastlehotel.com E: info@redcastlehotel.com T: +353 74 93 85555



#### OLD SCHOOLHOUSE QUILTS

#### Nicola Doherty-Roe

Sleadrin, Buncrana, Co. Donegal Tel: 00353 (0)87 7666045 Email: nicoladroe@hotmail.com

#### Professional Long-Arm Quilting

Plus a Selection of Fabrics and Wide Widths to choose from





## WE ARE LOOKING FOR





TRAVEL







BUY TICKETS ONLINE WWW.LOUGHFOYLEFERRY.COM

SAILING BEGINS AROUND EASTER 2023/24

Check social media for exact dates







#### **Community Rural Ireland**

Scan QR code for information on our timetables & services Alternatively call the office on (074) 974 1644





Price per metre: 12 months €185; 6 summer months €140. Daily, weekly and monthly rates available. Lough Swilly Marina is located at Fahan, on the western shore of the Inishowen Peninsula and is a short distance from both Buncrana and Derry along the R238

Eircode: F93 W864

Ph: 086 108 2111

Office: (074) 936-0008

Eggman Tours

Tours Tailored to Your Needs Tours of Derry City Tours Throughout Ireland An Grianán of Aileach Tour Belfast Titanic Quarter - Inishowen 100 Tour Airport Pickups

Book a Tour with 2 Nights Stay in a B&B included:







Call us on: 00 353 871 175 151 Book via: eggmantours.ie





#### 

Scenic 20 minute crossing ••Vehicle and Passenger Ferry Service Summer Service: Sailings 7 days per week

#### www.swillyferry.com

#### E: swillyferry@gmail.com





#### **TOUR GUIDES**

Discover Inishowen; the jewel in Donegal's Crown and the beginning or the grand finale of the Wild Atlantic Way.

Use our Trail Guides to find some of the most scenic and iconic landmarks that the peninsula has to offer.



HERITAGE TRAIL

Follow the Heritage Trail as it meanders off the beaten track, (created in collaboration with the Sliabh Sneacht Centre), revealing prehistoric burial chambers and rock art, Celtic crosses, forts and castles.



#### WALKING TRAIL

Let the Walking Trail guide you along gentle coastal paths, take a peaceful moment by Glenevin waterfall or trek the highways and byways of breathtaking mountain walks.



#### **BEACH TRAIL**

Pick up the Beach Trail; discover stunning stretches of golden sands, comb for natures treasure in hidden coves, swim in the crystal clear waters of the Wild Atlantic Ocean.







#### **ART & CRAFT TRAIL**

This stunning peninsula couldn't help but inspire artists to create wonderful pieces of fine art, traditional crafts, design, tweed and textiles, pottery or bog-wood sculptures; each piece infused with the beauty of the surroundings and exclusive to our small part of the world. Let yourself be captivated by the history, heritage and landscapes of this ruggedly beautiful region.







Comhairle Contae Dhùn na nGall Donegal County Council

www.govisitinishowen.com/directories/trail-guides/

# FORT





Fort Dunree is located about seven miles north of Buncrana on the Inishowen Peninsula in Co. Donegal. The site is situated along the shores of Lough Swilly commanding a majestic view of the Lough and its shorelines.

Dramatic and breathtaking as the view is, the Fort was located here for its strategic position rather than its natural beauty

#### Our facilities include:

- Exhibition Centres
- Audio Visual Facilities
- Cafeteria
- Scenic Walks
- Majestic Views of Lough Swilly
- Car and Coach Parks
- Unique Flora and Fauna
- Birdlife

Dunree, Buncrana, Inishowen County Donegal, F93 C424

T: (+353) 7493 61817 E: dunree@eircom.net w: www.fortdunree.com/



🚦 Follow us on Facebook

#### **INISHOWEN WALKING FESTIVAL** SEPTEMBER 2024

## **GO VISIT** INISHOWEN

#### www.inishowenwalkingfestival.ie





圖



Partnership

ting an Active Dor

IRFLAND

An Roinn Forbartha Tuaithe agus Pobail Department of Rural and Community Development



People

Progress

Place

Development

Partnership

Dhún na nGall **Donegal County Council** 

RZDZ

INISHOWEN



